
Appendix 3
Photographic Record _ Heritage Attributes _ 1217 Fourth Line



Side Elevation _ 1217 Fourth Line


.



Contextual Heritage Attributes

Illustration of the then Two Storey W.C. Beaty Esq. House in the 1877 Historical Atlas of Halton Walker and Miles Toronto

Con 5, N.S. Lot 7. Trafalgar (North)



Contextual Heritage Attributes

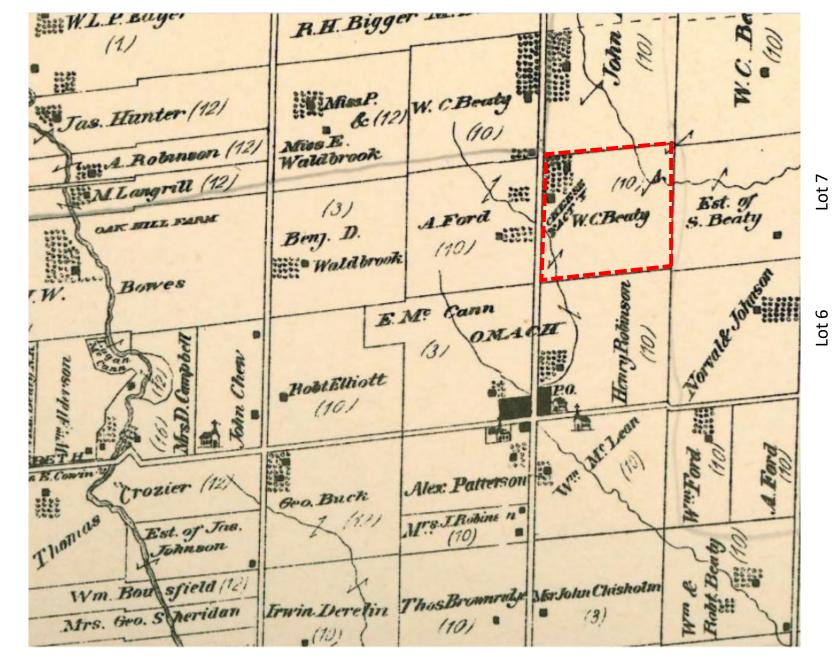
Context of the location of the original house as depicted in the

the 1877 Historical Atlas of Halton

Walker and Miles

Toronto

Northern Part of Trafalgar



Milton Heritage Inventory Record

This property was a Listed heritage resource since 2006. •

MILTON L.A.C.A.C. HERITAGE INVENTORY BUILDING TYPE: Rural Residential INVENTORY#: ADDRESS: 1211 Fourth Line BUILDING NAME: ORIGINAL USE: Farmhouse CONSTRUCTED:

DATE :

HISTORY

This house is estimated to in the early 1900s.

Farmhouse

ARCHITECTURAL COMMENTS

PRESENT USE:

DESIGNATION:

WALLS: A single storey red stretcher brick house with quoins prick design, five bays and prick side chimney.

ROOF: Medium hipped roof with asphalt shingle, projecting wood eaves, plain soffit and fascia, centre gable with moulded verges WINDOWS: Plain, flat double

wood trimmed windows with stone lug sills and stone voussoirs.

DOORWAYS: A centre doorway with moulded wood trim, side ights, multi-light transom, single leaf, five panels and stone voussoir.

PORCHES: A cement platform porch ith single, straight front step.

OTHERS:

ha	ave been constructed
s d	

C. AND STATIST

John Charles Beaty

BIRTH	1790 County Cavan, Ireland
DEATH	23 Apr 1870 (aged 79–80) Halton, Halton Regional Municipality, Ontario, Canad
BURIAL	<u>Omagh Church of Christ Cemetery</u> Milton, Halton Regional Municipality, Ontario, Canad

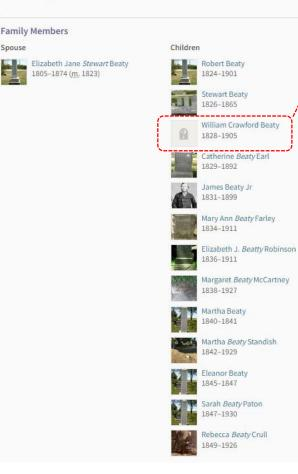
John Beaty was born in Killashandra, County, Cavan, Ireland

Inscription

Family Members

Spouse

Born in Ireland and for 50 years residents of Trafalgar Township. Settlers of Crown Land Lot 7, Con 5 New Survey. John and Elizabeth Beaty and family were founding members of the Church of Christ, Omagh Ont. First the congregation met in the Beaty home, then in the local School house, and finally in the "Meeting House" as the church was called when it opened Oct 12 1851



William Crawford Beaty

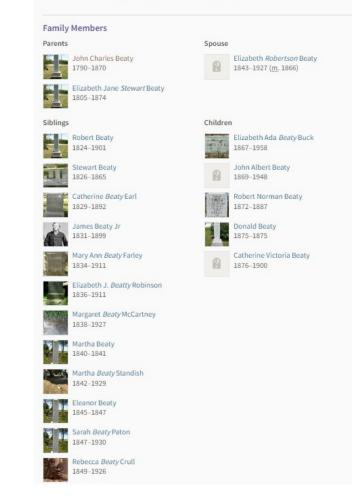
BIRTH	6 Jan 1828
DEATH	22 Aug 1905 (aged 77) Toronto, Toronto Municipality, Ontario, Canada
BURIAL	Park Lawn Cemetery Toronto, Toronto Municipality, Ontario, Canada

William is remembered on his parents gravestone in Milton Ont. Cenotaph here

Inscription

interred in Park Lawn Cemetery, Toronto Ont.

William C. Beatty, teacher and farmer was the first preacher at Church of Christ, formerly Disciples of Christ, Omagh Ont. where he served in this capacity for many years



Extract from the Historical Book

Νο	Instrument	Dated	Registered		То	Acres		Description
NO	Patent		11 April 1825		John Beaty	Acres 100		SW 1/2
3842	B & Sale		17 Nov 1846		John Beaty	100		NE 1/2
(illegible)				John Beaty Wife	Stewart Beaty	100		E 1/2
(incgibic) 2775M	Release			Robert Beaty, Catharine Earl, wife of James C. Earl.		100		W $\frac{1}{2}$ of Lot 7. also the interest of [illegible) said party of
277500	Trelease	21 April 1073	20 June 1073	James Beaty, the younger, Mary {illegible]. widow, Elizabeth Robinson, wife of Henry Robinson, Margaret McCarluey, wife of William McCarluey, Martha [illegible], Rebecca Beaty, spinster, all the surviving sons and daughters of the late John Beaty except Sarah Paton, wife of John Paton the party hereafter named of the part of the first[illegible].he	Third Part	100		(illegible) 20 acres of wood land of the east ½ of(illegible) lot as described in and reserved in deed made by the said John Beaty in his lifetime to Stewart Beaty another son since deceased.
				third said James C. Earl, Henry Robinson and William McCartney of the Second Part				
2776	Release	25 April 1879	920 June 1879	Sarah Paton, wife of John Paton one of the daughters of the late John Beaty deceased (Illegible) hereinafter named of the third part of the first part.	<u> </u>	100		W ½ of I of 7
3165	Proof of Will	25 Dec 1865	5 July 1881	The said John Paxton of the second part. John Beaty	(Illegible)	(Illegit	ole)	(Illegible)
			_					
3169N	Mortgage	22 Feb 1881	5 Feb 1881	William C. Beaty & Wife	Peter McCulloch	50		N 1/2 of W 1/2
6482U	Mortgage	22 Nov 1899	5 Feb 1881	William C. Beaty & Wife	Robert Beaty	\$	4,230.00	100 acres W 1/2 (Illegible)
7863	Proof of Will	12-Mar-00	22-Feb-02	Peter McCulloch	Agnes McCulloch			N 1/2 of W 1/2
8690	Not. Of [illegible] & sale	1896-01-26	27 Sept 1905	Peter McCulloch	William C. Beaty,			
8691		26 Sept 1905	527 Sept 1905	Agnes McCulloch	John Albert Slacer	\$3000) +interest	50 acres N ½
9355	B & Sale	16 April 1908	316 April 1908	John Albert Slacer	William C. Beaty, Elizabeth Beaty, Robert Beaty & Mathew Clements	\$	3,500.00	50 acres of N 1/2
10135	Release	23Nov 1910	25 Nov 1910	John Slacer+ Maria Slacer+ John A. Slacer	William Hadley Slacer	[illegib \$975	ole]	50 acres N ½
12583	Grant	30 March 1918	02-Apr-18	William Hadley Slacer + wife	Clifford Cartridge		6,000.00	50 acres of $W^{1/2}_{2}$ of $SW^{1/2}_{2}$
13698	Grant		09-Mar-21	Clifford Clarridge + wife	James Irvine Devlin	\$	9,520.00	50 acres of NW $\frac{1}{2}$ of SW $\frac{1}{2}$ and 50 acres of SE $\frac{1}{2}$ of SW $\frac{1}{2}$

Extract from the Historical Book

Νο	Instrument	Dated	Registered	From	То	Acres	Description
14552	Grant	26 March 1923		James Irvine Devlin + wife	James Devlin	\$ 9,500.00	50 acres of NW $\frac{1}{2}$ of SW $\frac{1}{2}$ and 50 acres of SE $\frac{1}{2}$ of SW $\frac{1}{2}$
15029	Grant	28 May 1924	28-Jun-24	William H. Devlin + Samuel Thomas Devlin, exors Of will of James Devlin and Ellen Devlin	Said Samuel Thomas Devlin	[illegible]	50 acres of NW $^{1\!\!/}_2$ of SW $^{1\!\!/}_2$ and 50 acres of SE $^{1\!\!/}_2$ of SW $^{1\!\!/}_2$
16184	Grant	6-Oct-27	12-Oct-27	Samuel Thomas Devlin + wife	James O'Connor	\$ 8,500.00	50 acres of NW $\frac{1}{2}$ of SW $\frac{1}{2}$ and 50 acres of SE $\frac{1}{2}$ of SW $\frac{1}{2}$
21850	Grant	2-Jan-1947		James O'Connor + wife	William H. Devlin	\$ 6,200.00	100 acres SW ½
221850	Grant	19 Jan 1947	27 Aug 1947	William H. Devlin + wife	The Director, Veterans Land Act	\$ 4,800.00	SW1⁄2
451	By-law	31 May 1950	1-May-50	Re: Planning Act		.,	
244620	Grant	10 March 1954	2 March 1954	The Director, Veterans Land Act	John Donald Devlin	\$ 4,800.00	100 SW 1/2
294630	Grant	10 March 1954	10 March 1951	John Donald Devlin	William H. Devlin	[illegible]	100 SW 1/2
294630	Grant	10 March 1954		William H. Devlin + wife	[illegible] Peterson + Ebba Peterson	16000	100 acres SW1/2
77239	Grant	25 March 1958	8 10-Apr-58	'[illegible] Peterson + Ebba Peterson	Edward Tor + Joseph [illegible]	\$2+ C	100 acres of SW ¹ / ₂
84551	Grant	14Aug 1958	20-Aug-58	Joseph [illegible]	Edward Tor	1	100 acres SW1/2
101116	Grant	17 July 1959	13-Aug-59	Edward Torr + wife	The Corporation of the Township of Trafalgar	5	Pt. Lot 7 [illegible]
				October 18, 1961 Amalgamation of Oakville - Trafalgar			
311235	Grant	13 July 1970	21 April 1971	Edward Tor + wife	Edward Tor + Lucy Tor, hi wife, joint tenants	s\$2 NLA	SW½ lot 7 (100 acres)
20R-5728	Reference Plan		27 April 1982				See plan re: 311235 and 101115
564802	Agreement		15 Oct 1982	The Regional Municipality of Halton	Edward Torr and Lucy Tor	rCovenants	See plan re: 311235 and 101116. Pt. SW 1/2, des. Pts 1 and 2 on 20R-5728.
601224	Release		13 June 1984	The Regional Municipality of Halton	Edward Torr and Lucy Tor	r	Agreement #564802
601225	Grant			Edward Torr and Lucy Torr	Alfred J. Tor and Susan M. J.T.		Part SW ½ des. As Part 1 on 20R-5728
20R-8701	Reference Plan		25May 1988				Part 1 re: 311235
695686 727622	Grant Transfer		30 June 6-Sep-89	781240 Ontario Ltd. Intrust 781240 Ontario Ltd.	Edward and Lucy Torr 849669 Ontario Ltd.	\$1,110,659 \$4,442,636	Part SW ¹ / ₂ des as part 1 on 20R-8701 Part SW ¹ / ₂ des as Pt 1 20R-8701

• Massing of the one storey brick Italianate-style house with stone veneer on new concrete foundation



West Before Rehabilitation

West Façade After Rehabilitation


Low hipped roof with protruding eaves and central gable



West and South Façade Before Rehabilitation

West and South Façade After Rehabilitation

The North and South chimneys of the house were rebuilt to their original style







Exterior Flemish bond masonry with buff brick quoins and dichromatic string course



North Façade Before Rehabilitation



North Façade After Rehabilitation

Exterior Flemish bond masonry with buff brick quoins and dichromatic string course




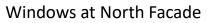
North East Façade **Before** Rehabilitation

North East Façade After Rehabilitation

Six over six flat windows with plain trim, stone headers and lug sills









Six over six flat windows with plain trim, stone headers and lug sills



Windows at West Facade

Wide entrance with a six panel front door, transom and side lights







Prior to restoration

Restored Front Door Interior

Decorative interior window casings with medallions in the original living room

 $f{*}$ The windows of the original house were replaced with Heritage Series Kolbe wood windows







Prior to restoration

Replaced Window

Replaced Window

Interior window casings with medallions in the original living room



Prior to restoration

Restored Window Casing

Restored Window Casing



Original Pine Wood Flooring





Restored Flooring

Restored Flooring

Restored Flooring

Prior to restoration Fireplace 1

Physical Attributes

Two Brick Fireplaces





Restored Fireplace 2

Restored Fireplace 1

Restored exterior brick wall and rehabilitated stone veneer on concrete foundation



Restored exterior brick wall and rehabilitated stone veneer on concrete foundation







After

After

Physical Attributes Restored brick wall and windows








Rehabilitated Attic





Condition of Attic prior to rehabilitation

Rehabilitated Attic

Rehabilitated Attic